

DEPARTMENT OF THE ARMY

CORPS OF ENGINEERS, MOBILE DISTRICT 218 SUMMIT PARKWAY, SUITE 222 HOMEWOOD, ALABAMA 35209

CESAM-RD-N
PUBLIC NOTICE NO. SAM-2020-00857-CMS

September 17, 2020

JOINT PUBLIC NOTICE U.S. ARMY CORPS OF ENGINEERS

STATE OF ALABAMA DEPARTMENT OF ENVIRONMENTAL MANAGEMENT

PROPOSED DISCHARGE OF FILL MATERIAL INTO WETLANDS ASSOCIATED WITH THE CONSTRUCTION OF A RESIDENTIAL DEVELOPMENT IN BERLIN, CULLMAN COUNTY, ALABAMA

TO WHOM IT MAY CONCERN: This District has received an application for a Department of the Army (DA) permit pursuant to Section 404 of the Clean Water Act (33 U.S.C. 1344). Please communicate this information to interested parties.

APPLICANT: RAM-Kingfisher Subdivision Partners, LLC

Attention: Mr. Rodney Barstein

2200 Magnolia Avenue South, Suite C

Birmingham, Alabama 35205 rodney@retailspecialists.com

AGENT: Environmental, Inc.

Attention: Heath Belyeu 1345 Blair Farms Road Odenville, Alabama 35120 hbelyeu@envciv.com

LOCATION: The proposed project is located in wetlands in Berlin, Cullman County, Alabama. Specifically, the project boundary is located within Section 10, Township 10 South and Range 2 West. Center coordinates of the project site are latitude 34.179968, longitude -86.738712. The project is located in the Mulberry Fork 8-digit hydrologic unit code (HUC 03160109).

PROJECT PURPOSE: The basic project purpose is housing.

PROPOSED WORK: The applicant is requesting authorization to discharge fill material into waters of the United States (U.S.) in association with the construction of a residential subdivision comprised of single-family homes. The discharge would result in unavoidable loss of 4.89 acres of wetlands associated with the construction of roads and residential lots.

CESAM-RD-N

AVOIDANCE & MINIMIZATION: According to the applicant, 3.2 acres of wetlands and a 2.35 acre impoundment will be avoided. The U.S. Army Corps of Engineers (USACE) has not verified the adequacy of the applicant's avoidance and minimization efforts at this time.

COMPENSATORY MITIGATION: The applicant proposes to purchase wetland credits from an approved mitigation bank.

The applicant will apply for certification from the State of Alabama in accordance with Section 401(a) (1) of the Clean Water Act. Upon completion of the required advertising and public comment review, a determination relative to water quality certification will be made by the Alabama Department of Environmental Management.

This public notice is being distributed to all known interested persons in order to assist in developing facts on which a decision by the USACE can be based. For accuracy and completeness of the record, all data in support of or in opposition to the proposed work should be submitted in writing setting forth sufficient detail to furnish a clear understanding of the reasons for support or opposition. The decision whether to issue a permit will be based on an evaluation of the probable impact, including cumulative impacts, of the proposed activity on the public interest. That decision will reflect the national concern for both protection and use of important resources. The benefit which reasonably may be expected to accrue from the proposal must be balanced against its reasonably foreseeable detriments. All factors which may be relevant to the proposal will be considered, including the cumulative effects thereof; among those are conservation, economics, aesthetics, general environmental concerns, wetlands, cultural values, fish and wildlife values, flood hazards, flood plain values, land use, navigation, shoreline erosion and accretion, recreation, water supply and conservation, water quality, energy needs, safety, food production, and in general, the needs and welfare of the people.

The USACE is soliciting comments from the public; Federal, State, and local agencies and officials; Indian Tribes; and other interested parties in order to consider and evaluate the impacts of this proposed activity. Any comments received will be considered by the USACE to determine whether to issue, modify, condition or deny a permit for this proposal. To make this decision, comments are used to assess impacts on endangered species, historic properties, water quality, general environmental effects, and the other public interest factors listed above. Comments are used in the preparation of an Environmental Assessment and/or an Environmental Impact Statement pursuant to the National Environmental Policy Act. Comments are also used to determine the need for a public hearing and to determine the overall public interest of the proposed activity.

Any person may request, in writing, within the comment period specified in this notice, that a public hearing be held to consider this application. Requests for public hearings shall state with particularity, the reasons for holding a public hearing.

Evaluation of the probable impacts involving deposits of dredged or fill material into waters of the United States will include the application of guidelines established by the Administrator of the U.S. Environmental Protection Agency.

HISTORIC PROPERTIES: In accordance with Section 106 of the National Historic Preservation Act and Appendix C of 33 CFR 325, the undertaking defined in this notice is being considered for the potential to affect cultural and historic properties within the permit area. The USACE has not made a determination of effects to historic properties at this time. Copies of this public notice are being distributed to the State Historic Preservation Officer, federally recognized American Indian tribes, and the National Park Service, Division of Archaeological Services for review and comment.

ENDANGERED/THREATENED SPECIES: Preliminary review of this application and the U.S. Department of the Interior List of Endangered and Threatened Species indicates the following species have the potential to occur in the project watershed: gray bat, Indiana bat, northern long-eared bat, Black Warrior waterdog, and flattened musk turtle. An effects determination will be made during the evaluation process, at which time the USACE will initiate consultation with the United States Fish and Wildlife Service (USFWS), if necessary. Copies of this public notice are being sent to the USFWS for review and comment.

Correspondence concerning this Public Notice should refer to Public Notice Number SAM-2020-00857-CMS and should be directed to the District Engineer, U.S. Army Corps of Engineers Mobile District, Birmingham Field Office, Attention: Ms. Courtney Shea, 218 Summit Parkway, Suite 222, Homewood, Alabama 35209, with a copy to the Alabama Department of Environmental Management, Field Operations Division, Office of Field Services, Attention: Mr. Richard Hulcher, Post Office Box 301463, Montgomery, Alabama 36130-1463. Comments may also be submitted via e-mail to USACE at Courtney.M.Shea@usace.army.mil and to ADEM at fieldmail@adem.alabama.gov.

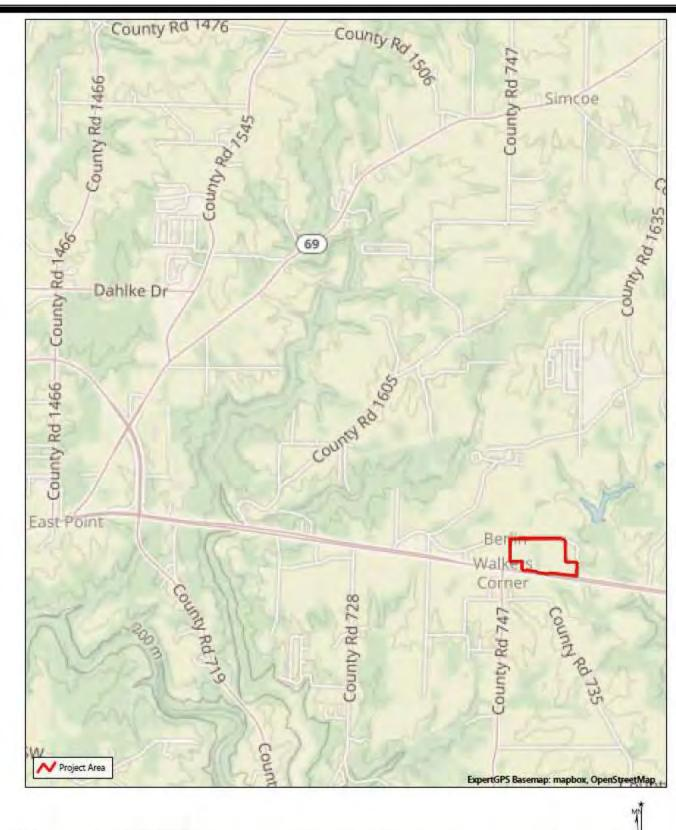
Comments should be received no later than **30 days** from the date of this Public Notice.

If you have any questions concerning this publication, you may contact the project manager via e-mail at **Courtney.M.Shea@usace.army.mil** or telephone number **(205) 381-8108**. Please refer to the above Public Notice number.

For additional information about our Regulatory Program, please visit our web site at http://www.sam.usace.army.mil/Missions/Regulatory.aspx.

MOBILE DISTRICT U.S. Army Corps of Engineers

Attachments



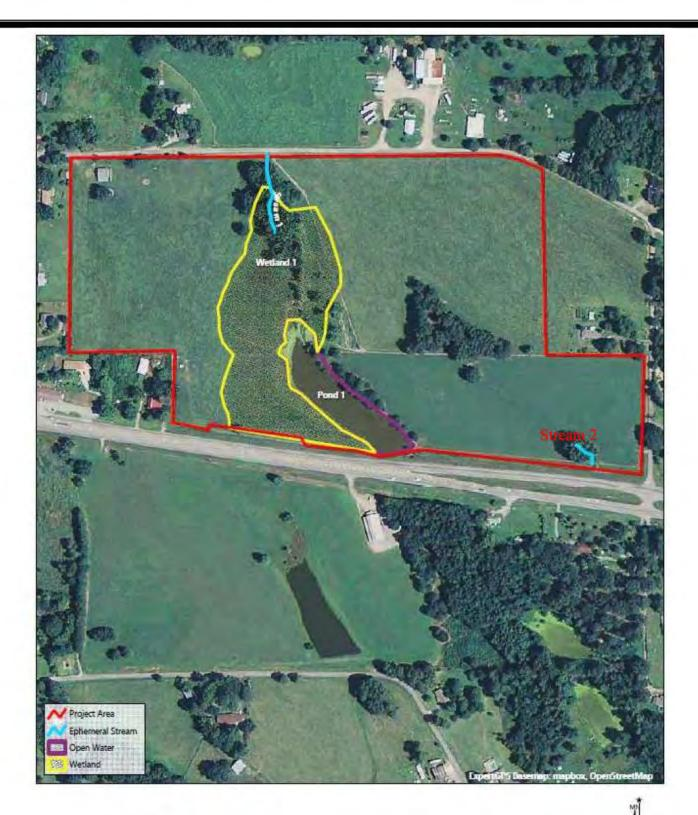
ExpertGPS



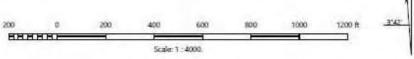
Environmental, Inc.

Subject: King Fisher Farms Berlin, Cullman County, Alabama Environmental, Inc. Project No.: SAI01E1916 Figure 1 Site Locator Map SAM-2020-00857-CMS









Environmental, Inc.

Subject: King Fisher Farms Berlin, Cullman County, Alabama Environmental, Inc. Project No.: SAI01E1916 Figure 2 Waters of the U.S. Map-Aerial SAM-2020-00857-CMS



