

DEPARTMENT OF THE ARMY U.S. ARMY CORPS OF ENGINEERS, MOBILE DISTRICT P.O.BOX 2288 MOBILE, AL 36628-0001

CESAM-RD-A March 28, 2024

MEMORANDUM FOR RECORD

SUBJECT: US Army Corps of Engineers (Corps) Pre-2015 Regulatory Regime Approved Jurisdictional Determination in Light of *Sackett v. EPA*, 143 S. Ct. 1322 (2023), 1 SAM-2001-04269-U (MFR 1 of 1)²

BACKGROUND. An Approved Jurisdictional Determination (AJD) is a Corps document stating the presence or absence of waters of the United States on a parcel or a written statement and map identifying the limits of waters of the United States on a parcel. AJDs are clearly designated appealable actions and will include a basis of JD with the document.³ AJDs are case-specific and are typically made in response to a request. AJDs are valid for a period of five years unless new information warrants revision of the determination before the expiration date or a District Engineer has identified, after public notice and comment, that specific geographic areas with rapidly changing environmental conditions merit re-verification on a more frequent basis.⁴ For the purposes of this AJD, we have relied on section 10 of the Rivers and Harbors Act of 1899 (RHA),⁵ the Clean Water Act (CWA) implementing regulations published by the Department of the Army in 1986 and amended in 1993 (references 2.a. and 2.b. respectively), the 2008 Rapanos-Carabell guidance (reference 2.c.), and other applicable guidance, relevant case law and longstanding practice, (collectively the pre-2015 regulatory regime), and the Sackett decision (reference 2.d.) in evaluating jurisdiction.

This Memorandum for Record (MFR) constitutes the basis of jurisdiction for a Corps AJD as defined in 33 CFR §331.2. The features addressed in this AJD were evaluated consistent with the definition of "waters of the United States" found in the pre-2015 regulatory regime and consistent with the Supreme Court's decision in *Sackett*. This AJD did not rely on the 2023 "Revised Definition of 'Waters of the United States," as

¹ While the Supreme Court's decision in *Sackett* had no effect on some categories of waters covered under the CWA, and no effect on any waters covered under RHA, all categories are included in this Memorandum for Record for efficiency.

² When documenting aquatic resources within the review area that are jurisdictional under the Clean Water Act (CWA), use an additional MFR and group the aquatic resources on each MFR based on the TNW, interstate water, or territorial seas that they are connected to. Be sure to provide an identifier to indicate when there are multiple MFRs associated with a single AJD request (i.e., number them 1, 2, 3, etc.).

³ 33 CFR 331.2.

⁴ Regulatory Guidance Letter 05-02.

⁵ USACE has authority under both Section 9 and Section 10 of the Rivers and Harbors Act of 1899 but for convenience, in this MFR, jurisdiction under RHA will be referred to as Section 10.

SUBJECT: Pre-2015 Regulatory Regime Approved Jurisdictional Determination in Light of *Sackett v. EPA*, 143 S. Ct. 1322 (2023), SAM-2001-04269-U

amended on 8 September 2023 (Amended 2023 Rule) because, as of the date of this decision, the Amended 2023 Rule is not applicable Alabama due to litigation.

1. SUMMARY OF CONCLUSIONS.

a. Provide a list of each individual feature within the review area and the jurisdictional status of each one (i.e., identify whether each feature is/is not a water of the United States and/or a navigable water of the United States).

| Waters Name | Latitude | Longitude | Water s Size (acres) | Type Of Aquatic Resource | Geographic Authority |
|-------------|-----------|------------|----------------------------|--------------------------------|-------------------------|
| W 1 | 30.659273 | -88.057232 | 0.141 | NON-WOTUS-WETL.NEGATIVE- A7 | None |
| W 2 | 30.658875 | -88.055967 | 0.447 | NON-WOTUS-WETL.NEGATIVE- A7 | None |
| W 3 | 30.660631 | -88.05639 | 0.175 | NON-WOTUS-WETL.NEGATIVE- A7 | None |
| W 4 | 30.660005 | -88.055858 | 0.735 | NON-WOTUS-WETL.NEGATIVE- A7 | None |
| W 5 | 30.659851 | -88.055188 | 0.815 | NON-WOTUS-WETL.NEGATIVE- A7 | None |
| W 6 | 30.661277 | -88.055563 | 0.083 | NON-WOTUS-WETL.NEGATIVE- A7 | None |
| W 7 | 30.661087 | -88.055133 | 0.135 | NON-WOTUS-WETL.NEGATIVE- A7 | None |
| W 8 | 30.660576 | -88.054400 | 0.156 | NON-WOTUS-WETL.NEGATIVE- A7 | None |
| W 9 | 30.659747 | -88.054007 | 0.084 | NON-WOTUS-WETL.NEGATIVE- A7 | None |
| W 10 | 30.660380 | -88.053579 | 0.044 | NON-WOTUS-WETL.NEGATIVE- A7 | None |
| W 11 | 30.660060 | -88.052682 | 0.269 | NON-WOTUS-WETL.NEGATIVE- A7 | None |
| W 12 | 30.662208 | -88.054254 | 0.653 | NON-WOTUS-WETL.NEGATIVE- A7 | None |
| W 13 | 30.661606 | -88.054042 | 0.054 | NON-WOTUS-WETL.NEGATIVE- A7 | None |
| W 14 | 30.660876 | -88.052670 | 0.128 | NON-WOTUS-WETL.NEGATIVE- A7 | None |
| W 15 | 30.661033 | -88.052432 | 0.036 | NON-WOTUS-WETL.NEGATIVE- A7 | None |
| W 16 | 30.660194 | -88.051533 | 0.233 | NON-WOTUS-WETL.NEGATIVE- A7 | None |

SUBJECT: Pre-2015 Regulatory Regime Approved Jurisdictional Determination in Light of *Sackett v. EPA*, 143 S. Ct. 1322 (2023), SAM-2001-04269-U

| Waters Name | Latitude | Longitude | Water s Size | Type Of Aquatic Resource | Geographic Authority |
|-------------|-----------|------------|-----------------|-------------------------------------|-------------------------|
| | | | (acres) | | • |
| W 17 | 30.662284 | -88.053213 | 0.258 | NON-WOTUS-WETL.NEGATIVE- A7 | None |
| W 18 | 30.662193 | -88.052831 | 0.030 | NON-WOTUS-WETL.NEGATIVE- A7 | None |
| W 19 | 30.661964 | -88.051448 | 0.072 | NON-WOTUS-WETL.NEGATIVE- A7 | None |
| W 20 | 30.660419 | -88.050506 | 0.131 | NON-WOTUS-WETL.NEGATIVE- A7 | None |
| EC 1 | 30.661682 | -88.053936 | 0.032 | NON-WOTUS- STREAM.NEGATIVE-A5 | None |
| OW 1 | 30.659154 | -88.054750 | 0.729 | NON-JD,PRE- AMBLE, ART.LAKE.POND | None |
| OW 2 | 30.659822 | -88.052249 | 0.452 | NON-JD.PRE- AMBLE,.ART.LAKE.POND | None |

REFERENCES.

- a. Final Rule for Regulatory Programs of the Corps of Engineers, 51 FR 41206 (November 13, 1986).
- b. Clean Water Act Regulatory Programs, 58 FR 45008 (August 25, 1993).
- c. U.S. EPA & U.S. Army Corps of Engineers, Clean Water Act Jurisdiction Following the U.S. Supreme Court's Decision in *Rapanos v. United States* & *Carabell v. United States* (December 2, 2008)
- d. Sackett v. EPA, 598 U.S., 143 S. Ct. 1322 (2023)
- e. 2008 Rapanos Guidance
- f. 1980s preamble language (including regarding waters and features that are generally non-jurisdictional) (51 FR 41217 (November 13, 1986) and 53 FR 20765 (June 6, 1988))
- 3. REVIEW AREA. The review area is a large vacant parcel that encompasses 60.5 acres and is centered at latitude 30.660525, longitude -88.053584 in Mobile, Mobile County, Alabama. The site is located within the South Atlantic-Gulf Region 8-digit hydrologic unit code (03160204) and is immediately north of the Alabama State Port Authority property on the Garrows Bend section of Mobile Bay.

SUBJECT: Pre-2015 Regulatory Regime Approved Jurisdictional Determination in Light of *Sackett v. EPA*, 143 S. Ct. 1322 (2023), SAM-2001-04269-U

- 4. NEAREST TRADITIONAL NAVIGABLE WATER (TNW), INTERSTATE WATER, OR THE TERRITORIAL SEAS TO WHICH THE AQUATIC RESOURCE IS CONNECTED. The nearest TNW is Garrows Bend/Mobile Bay (911-feet from the site), which is on the Mobile District's Section 10 Waters List. Section 10 waters are a subset of TNWs. ⁶
- 5. FLOWPATH FROM THE SUBJECT AQUATIC RESOURCES TO A TNW, INTERSTATE WATER, OR THE TERRITORIAL SEAS. N/A.
- 6. SECTION 10 JURISDICTIONAL WATERS⁷: Describe aquatic resources or other features within the review area determined to be jurisdictional in accordance with Section 10 of the Rivers and Harbors Act of 1899. Include the size of each aquatic resource or other feature within the review area and how it was determined to be jurisdictional in accordance with Section 10.8 N/A
- 7. SECTION 404 JURISDICTIONAL WATERS: Describe the aquatic resources within the review area that were found to meet the definition of waters of the United States in accordance with the pre-2015 regulatory regime and consistent with the Supreme Court's decision in Sackett. List each aquatic resource separately, by name, consistent with the naming convention used in section 1, above. Include a rationale for each aquatic resource, supporting that the aquatic resource meets the relevant category of "waters of the United States" in the pre-2015 regulatory regime. The rationale should also include a written description of, or reference to a map in the administrative record that shows, the lateral limits of jurisdiction for each aquatic resource, including how that limit was determined, and incorporate relevant references used. Include the size of each aquatic resource in acres or linear feet and attach and reference related figures as needed.

_

⁶ This MFR should not be used to complete a new stand-alone TNW determination. A stand-alone TNW determination for a water that is not subject to Section 9 or 10 of the Rivers and Harbors Act of 1899 (RHA) is completed independently of a request for an AJD. A stand-alone TNW determination is conducted for a specific segment of river or stream or other type of waterbody, such as a lake, where upstream or downstream limits or lake borders are established.

⁷ 33 CFR 329.9(a) A waterbody which was navigable in its natural or improved state, or which was susceptible of reasonable improvement (as discussed in § 329.8(b) of this part) retains its character as "navigable in law" even though it is not presently used for commerce, or is presently incapable of such use because of changed conditions or the presence of obstructions.

⁸ This MFR is not to be used to make a report of findings to support a determination that the water is a navigable water of the United States. The district must follow the procedures outlined in 33 CFR part 329.14 to make a determination that water is a navigable water of the United States subject to Section 10 of the RHA.

SUBJECT: Pre-2015 Regulatory Regime Approved Jurisdictional Determination in Light of *Sackett v. EPA*, 143 S. Ct. 1322 (2023), SAM-2001-04269-U

- a. TNWs (a)(1): N/A
- b. Interstate Waters (a)(2): N/A
- c. Other Waters (a)(3): N/A
- d. Impoundments (a)(4): N/A
- e. Tributaries (a)(5): N/A
- f. The territorial seas (a)(6): N/A
- g. Adjacent wetlands (a)(7): N/A

NON-JURISDICTIONAL AQUATIC RESOURCES AND FEATURES

a. Describe aquatic resources and other features within the review area identified as "generally non-jurisdictional" in the preamble to the 1986 regulations (referred to as "preamble waters"). Include size of the aquatic resource or feature within the review area and describe how it was determined to be non-jurisdictional under the CWA as a preamble water.

OW1 is a 0.729-acre artificial, excavated pond that does not have a continuous surface connection to a jurisdictional water and it is therefore not a water of the United States. This pond was excavated from uplands as a settling. basin during construction of the adjacent Alabama Port Authority Choctaw Point facility. This feature is surrounded entirely by uplands and exhibits no inflow or outflow.

OW2 is a 0.452-acre artificial, excavated pond that does not have a continuous surface connection to a jurisdictional water and it is therefore not a water of the United States. This pond was excavated from uplands as a settling basin during construction of the adjacent Alabama Port Authority Choctaw Point facility. This feature is surrounded entirely by uplands and exhibits no inflow or outflow.

b. Describe aquatic resources and features within the review area identified as "generally not jurisdictional" in the *Rapanos* guidance. Include size of the aquatic resource or feature within the review area and describe how it was determined to

⁹ 51 FR 41217, November 13, 1986.

SUBJECT: Pre-2015 Regulatory Regime Approved Jurisdictional Determination in Light of *Sackett v. EPA*, 143 S. Ct. 1322 (2023), SAM-2001-04269-U

be non-jurisdictional under the CWA based on the criteria listed in the guidance. N/A

- c. Describe aquatic resources and features identified within the review area as waste treatment systems, including treatment ponds or lagoons designed to meet the requirements of CWA. Include the size of the waste treatment system within the review area and describe how it was determined to be a waste treatment system. N/A
- d. Describe aquatic resources and features within the review area determined to be prior converted cropland in accordance with the 1993 regulations (reference 2.b.). Include the size of the aquatic resource or feature within the review area and describe how it was determined to be prior converted cropland. N/A
- e. Describe aquatic resources (i.e. lakes and ponds) within the review area, which do not have a nexus to interstate or foreign commerce, and prior to the January 2001 Supreme Court decision in "SWANCC," would have been jurisdictional based solely on the "Migratory Bird Rule." Include the size of the aquatic resource or feature, and how it was determined to be an "isolated water" in accordance with SWANCC. N/A
- f. Describe aquatic resources and features within the review area that were determined to be non-jurisdictional because they do not meet one or more categories of waters of the United States under the pre-2015 regulatory regime consistent with the Supreme Court's decision in *Sackett* (e.g., tributaries that are non-relatively permanent waters; non-tidal wetlands that do not have a continuous surface connection to a jurisdictional water).

W 1 is a 0.141-acre non-tidal wetland that does not have a continuous surface connection to a jurisdictional water and it is therefore not a water of the United States. This feature is surrounded entirely by uplands and exhibits no inflow or outflow.

W 2 is a 0.447-acre non-tidal wetland that does not have a continuous surface connection to a jurisdictional water and it is therefore not a water of the United States. This feature is surrounded entirely by uplands and exhibits no inflow or outflow.

W 3 is a 0.175-acre non-tidal wetland that does not have a continuous surface connection to a jurisdictional water and it is therefore not a water of the United States. This feature is surrounded entirely by uplands and exhibits no inflow or outflow.

SUBJECT: Pre-2015 Regulatory Regime Approved Jurisdictional Determination in Light of *Sackett v. EPA*, 143 S. Ct. 1322 (2023), SAM-2001-04269-U

W 4 is a 0.735-acre non-tidal wetland that does not have a continuous surface connection to a jurisdictional water and it is therefore not a water of the United States. This feature is surrounded entirely by uplands and exhibits no inflow or outflow.

W 5 is a 0.815-acre non-tidal wetland that does not have a continuous surface connection to a jurisdictional water and it is therefore not a water of the United States. This feature is surrounded entirely by uplands and exhibits no inflow or outflow.

W 6 is a 0.083-acre non-tidal wetland that does not have a continuous surface connection to a jurisdictional water and it is therefore not a water of the United States. This feature is surrounded entirely by uplands and exhibits no inflow or outflow.

W 7 is a 0.135-acre non-tidal wetland that does not have a continuous surface connection to a jurisdictional water and it is therefore not a water of the United States. This feature is surrounded entirely by uplands and exhibits no inflow or outflow.

W 8 is a 0.156-acre non-tidal wetland that does not have a continuous surface connection to a jurisdictional water and it is therefore not a water of the United States. This feature is surrounded entirely by uplands and exhibits no inflow or outflow.

W 9 is a 0.084-acre non-tidal wetland that does not have a continuous surface connection to a jurisdictional water and it is therefore not a water of the United States. This feature is surrounded entirely by uplands and exhibits no inflow or outflow.

W 10 is a 0.044-acre non-tidal wetland that does not have a continuous surface connection to a jurisdictional water and it is therefore not a water of the United States. This feature is surrounded entirely by uplands and exhibits no inflow or outflow.

W 11 is a 0.296-acre non-tidal wetland that does not have a continuous surface connection to a jurisdictional water and it is therefore not a water of the United States. This feature is surrounded entirely by uplands and exhibits no inflow or outflow.

SUBJECT: Pre-2015 Regulatory Regime Approved Jurisdictional Determination in Light of *Sackett v. EPA*, 143 S. Ct. 1322 (2023), SAM-2001-04269-U

W 12 is a 0.653-acre non-tidal wetland that does not have a continuous surface connection to a jurisdictional water and it is therefore not a water of the United States. This feature is surrounded entirely by uplands and exhibits no inflow or outflow.

W 13 is a 0.054-acre non-tidal wetland that does not have a continuous surface connection to a jurisdictional water. This feature is surrounded entirely by uplands and exhibits no inflow or outflow.

W 14 is a 0.128-acre non-tidal wetland that does not have a continuous surface connection to a jurisdictional water and it is therefore not a water of the United States. This feature is surrounded entirely by uplands and exhibits no inflow or outflow.

W 15 is a 0.036-acre non-tidal wetland that does not have a continuous surface connection to a jurisdictional water and it is therefore not a water of the United States. This feature is surrounded entirely by uplands and exhibits no inflow or outflow.

W 16 is a 0.233-acre non-tidal wetland that does not have a continuous surface connection to a jurisdictional water and it is therefore not a water of the United States. This feature is surrounded entirely by uplands and exhibits no inflow or outflow.

W 17 is a 0.258-acre non-tidal wetland that does not have a continuous surface connection to a jurisdictional water and it is therefore not a water of the United States. This feature is surrounded entirely by uplands and exhibits no inflow or outflow.

W 18 is a 0.030-acre non-tidal wetland that does not have a continuous surface connection to a jurisdictional water and it is therefore not a water of the United States. This feature is surrounded entirely by uplands and exhibits no inflow or outflow.

W 19 is a 0.072-acre non-tidal wetland that does not have a continuous surface connection to a jurisdictional water and it is therefore not a water of the United States. This feature is surrounded entirely by uplands and exhibits no inflow or outflow.

SUBJECT: Pre-2015 Regulatory Regime Approved Jurisdictional Determination in Light of *Sackett v. EPA*, 143 S. Ct. 1322 (2023), SAM-2001-04269-U

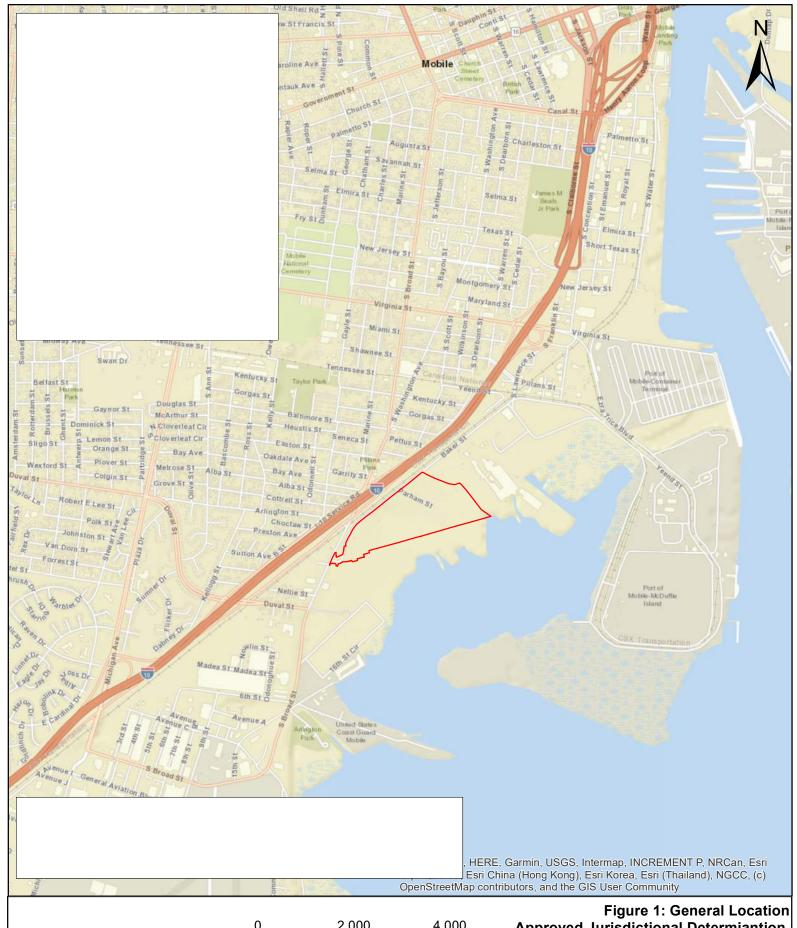
W 20 is a 0.131-acre non-tidal wetland that does not have a continuous surface connection to a jurisdictional water and it is therefore not a water of the United States. This feature is surrounded entirely by uplands and exhibits no inflow or outflow.

EC1 is a 0.032-acre non-relatively permanent stream segment that only carries water in response to rainfall events and it is therefore not a water of the United States. This feature is surrounded entirely by uplands and exhibits no inflow or outflow.


- 9. DATA SOURCES. List sources of data/information used in making determination. Include titles and dates of sources used and ensure that information referenced is available in the administrative record.
 - a. Corps personnel field visit on 2/14/24.
 - b. Hillshade, Site Location and Aerial, NRCS Hydric Soil Rating, NWI, HUC map, and Aquatic Resources Delineation Map.
 - c. National Regulatory Viewer, FEMA Flood map, accessed March 25, 2024.
 - d. Google Earth historical imagery 1997-2023.

10. OTHER SUPPORTING INFORMATION, N/A

11. NOTE: The structure and format of this MFR were developed in coordination with the EPA and Department of the Army. The MFR's structure and format may be subject to future modification or may be rescinded as needed to implement additional guidance from the agencies; however, the approved jurisdictional determination described herein is a final agency action.



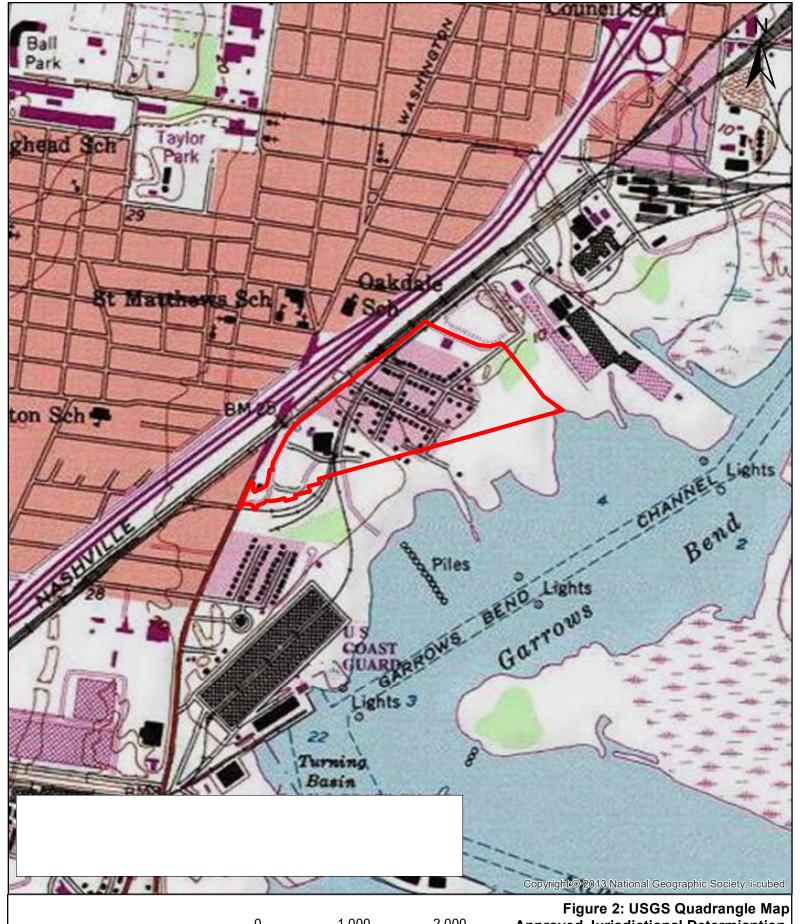




1" = 2,000'

Note: This map is not intended for construction.

Figure 1: General Location
Approved Jurisdictional Determination
Alabama State Port Authority
Logistics Park
Mobile, Mobile County, Alabama



VOLKERT

0 1,000 2,000 Feet

1" = 1,000'

Note: This map is not intended for construction.

Figure 2: USGS Quadrangle Map Approved Jurisdictional Determiantion Alabama State Port Authority Logistics Park Mobile, Mobile County, Alabama





500 1,000 Feet

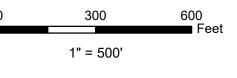
1" = 500'

Note: This map is not intended for construction.

Figure 3: Aerial Imagery Approved Jurisdictional Determiantion Alabama State Port Authority Logistics Park Mobile, Mobile County, Alabama







Note: This map is not intended for construction.



Figure 6: Wetland Map
Approved Jurisdictional Determiantion
Alabama State Port Authority
Logistics Park
Mobile, Mobile County, Alabama