
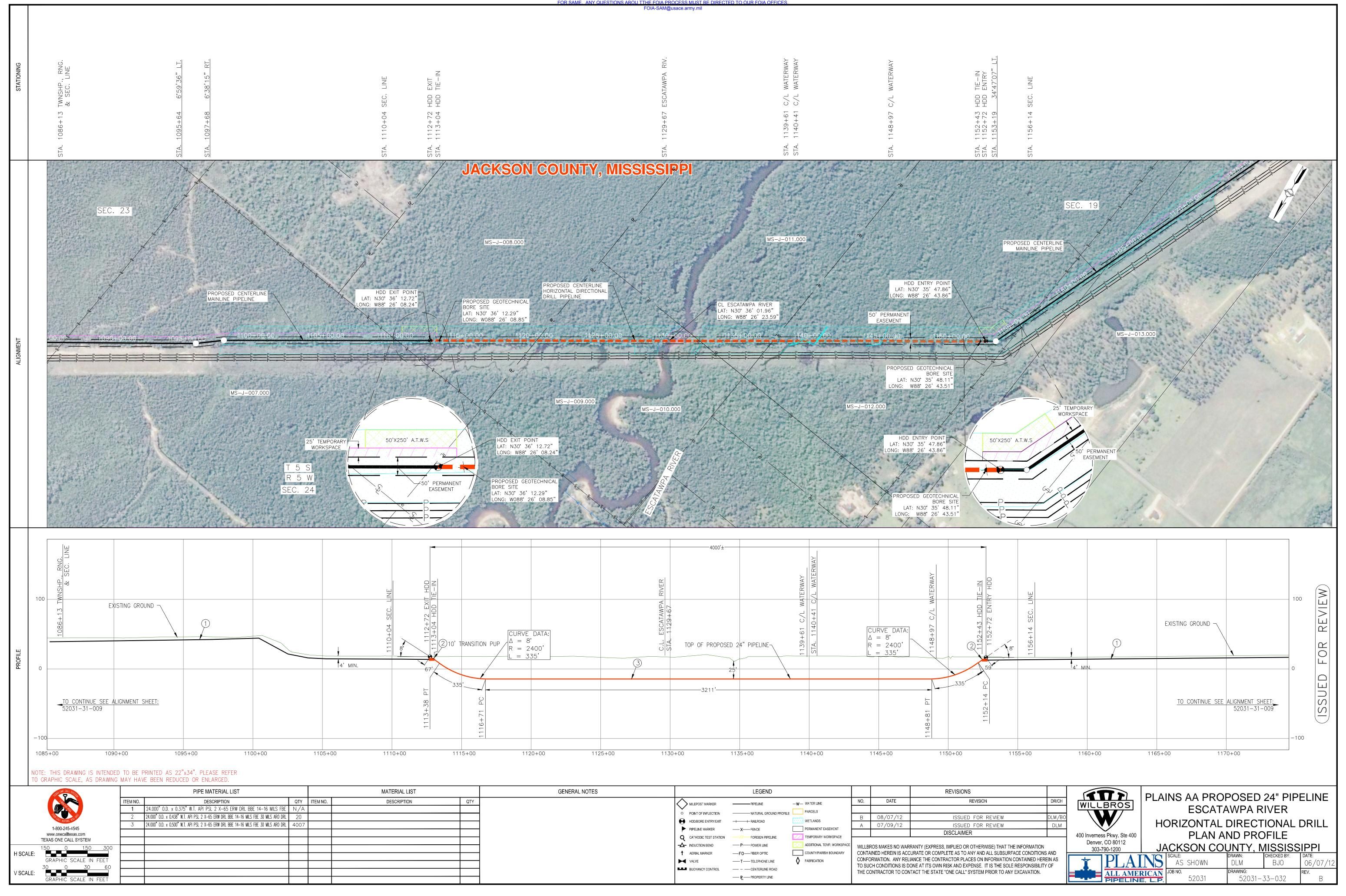


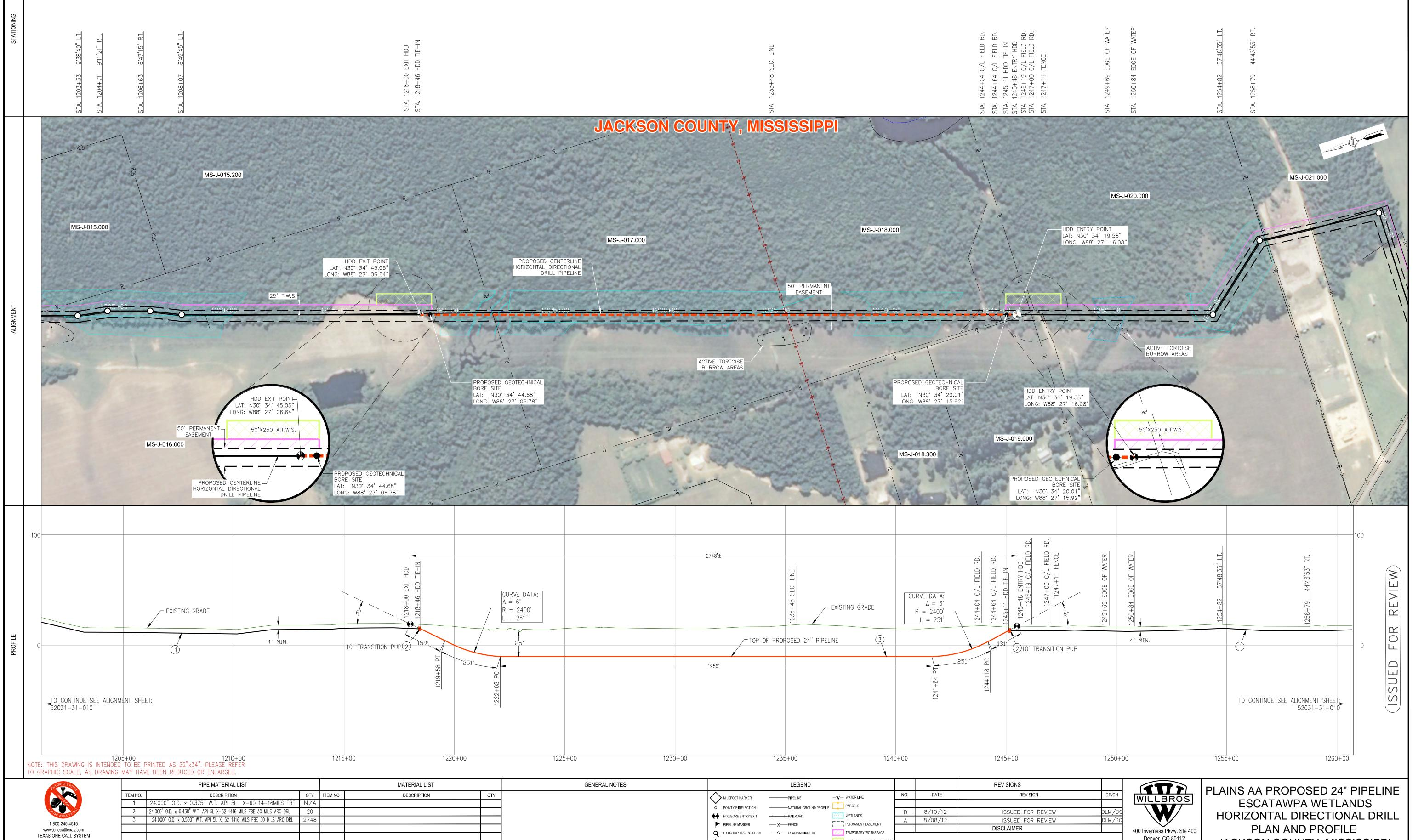


PLAINS SOUTHCAP L.L.C.
PLAN VIEW
41-MILE-LONG TEN-MILE FACILITY TO
PASCAGOULA PIPELINE PROJECT
JACKSON COUNTY, MS









INDUCTION BEND

AERIAL MARKER

BUOYANCY CONTROL

----POWER LINE

-FO-FIBER OPTIC

-----P_----PROPERTY LINE

ADDITIONAL TEMP. WORKSPAC

WILLBROS MAKES NO WARRANTY (EXPRESS, IMPLIED OR OTHERWISE) THAT THE INFORMATION

THE CONTRACTOR TO CONTACT THE STATE "ONE CALL" SYSTEM PRIOR TO ANY EXCAVATION.

CONTAINED HEREIN IS ACCURATE OR COMPLETE AS TO ANY AND ALL SUBSURFACE CONDITIONS AND

CONFORMATION. ANY RELIANCE THE CONTRACTOR PLACES ON INFORMATION CONTAINED HEREIN AS

TO SUCH CONDITIONS IS DONE AT ITS OWN RISK AND EXPENSE. IT IS THE SOLE RESPONSIBILITY OF

Denver, CO 80112

303-790-1200

JACKSON COUNTY, MISSISSIPPI

AS SHOWN

ВЈ□

52031-33-039

08/07/1

