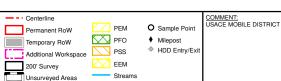
AS REQUIRED BY THE FREEDOM OF INFORMATION ACT (FOIA) THIS FILE IS BEING MADE AVAILABLE ONLINE BECAUSE THE MOBILE DISTRICT FOIA OFFICE HAS RECEIVED MORE THAN THREE (3) REQUESTS FOR SAME. ANY QUESTIONS ABOU TTHE FOIA PROCESS MUST BE DIRECTED TO OUR FOIA OFFICES. FOIA-SAM@usace.army.mil

Attachment A

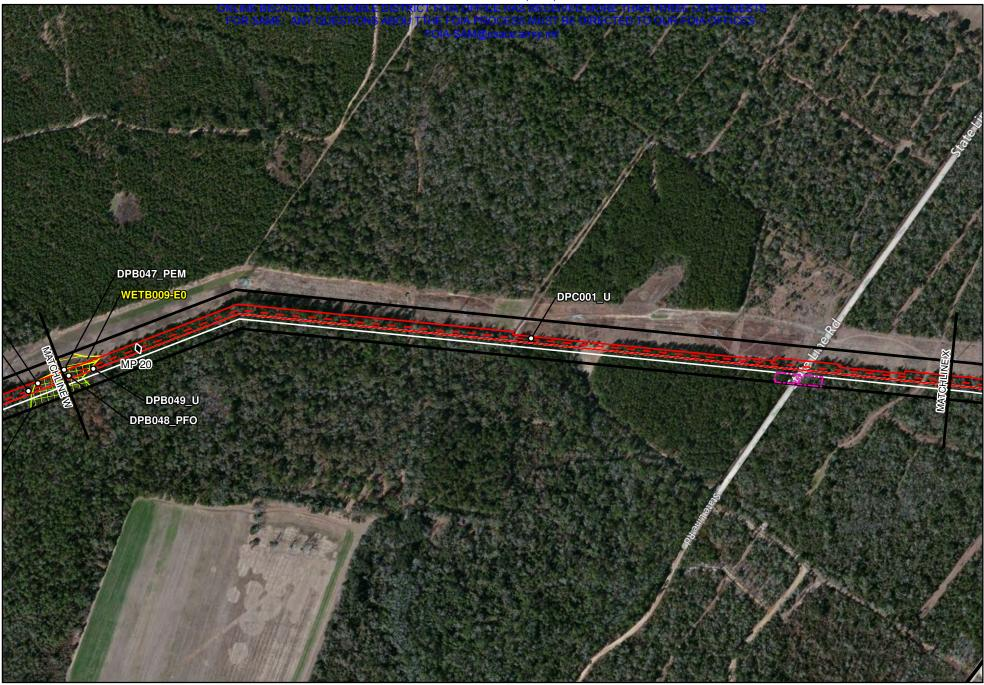
PCN Maps, Figures and Drawings



PLAINS SOUTHCAP L.L.C.
PLAN VIEW
41-MILE-LONG TEN-MILE FACILITY TO
PASCAGOULA PIPELINE PROJECT
MISSISSIPPI / ALABAMA











Background: Bing Maps Hybrid (201:
Mapper: J
Approved By: Pellminary Dra
SWCA Project No. 258
Date Produced: 8/20/201
Revision Dra
0 250 500 Feet
Units: Foot US

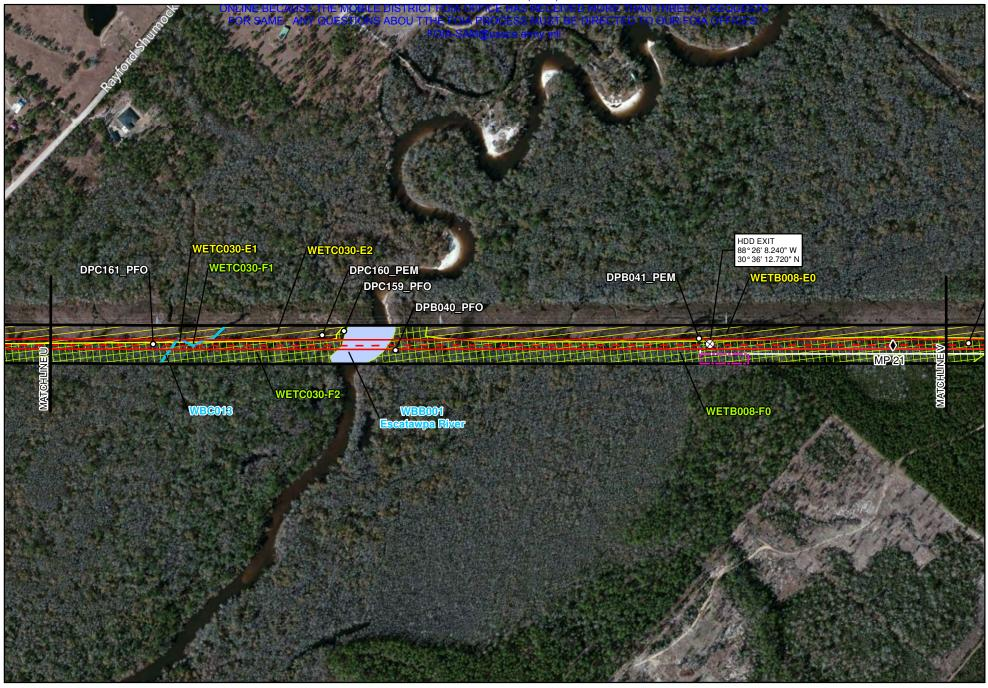






Unsurveyed Areas

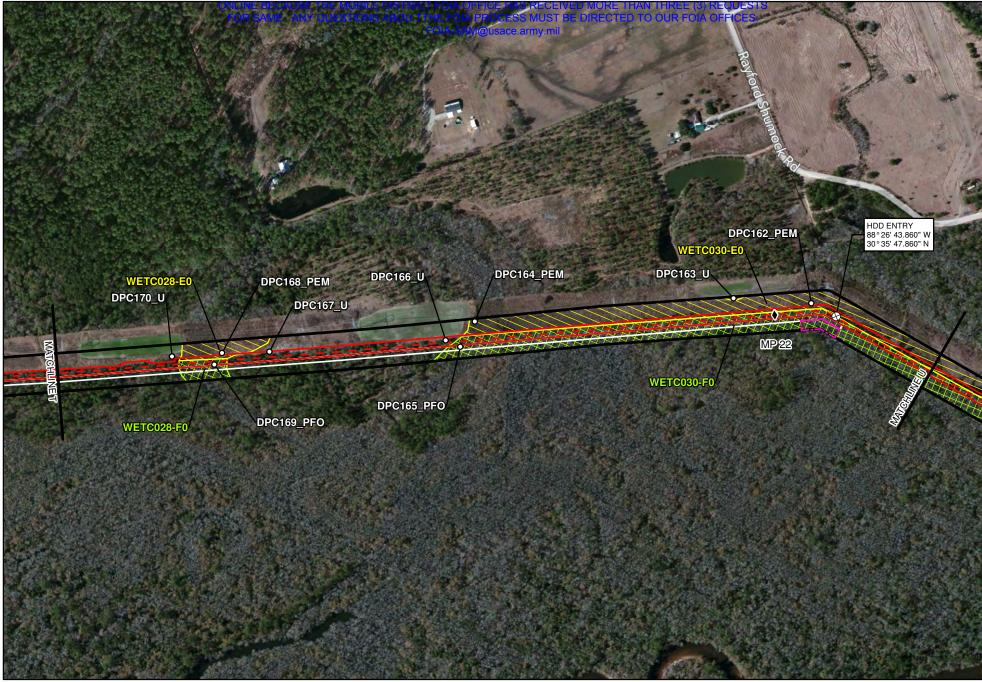




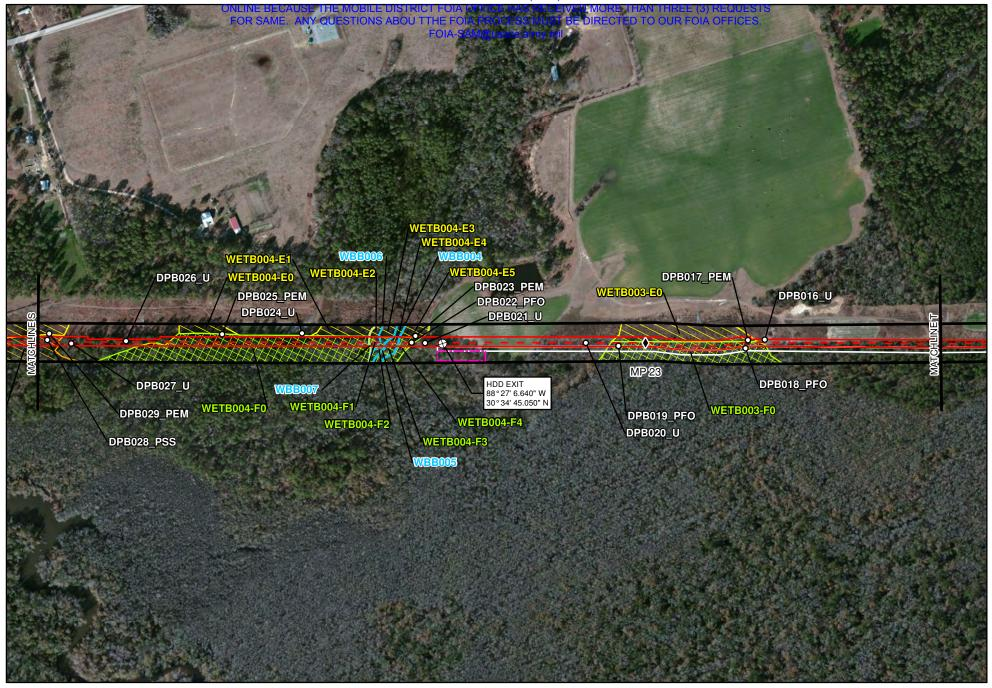


















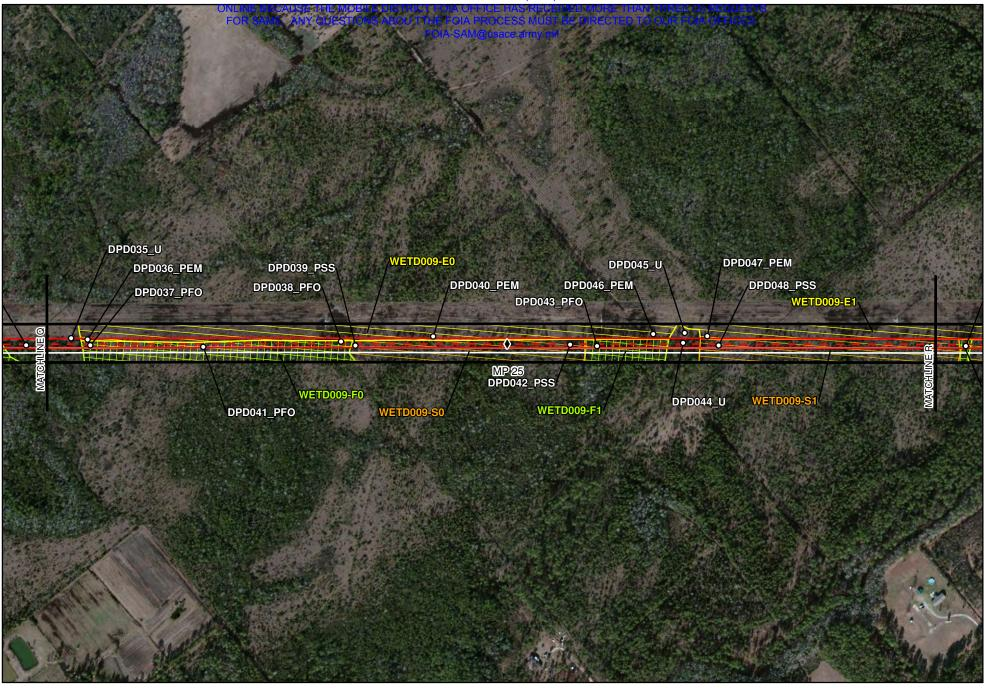









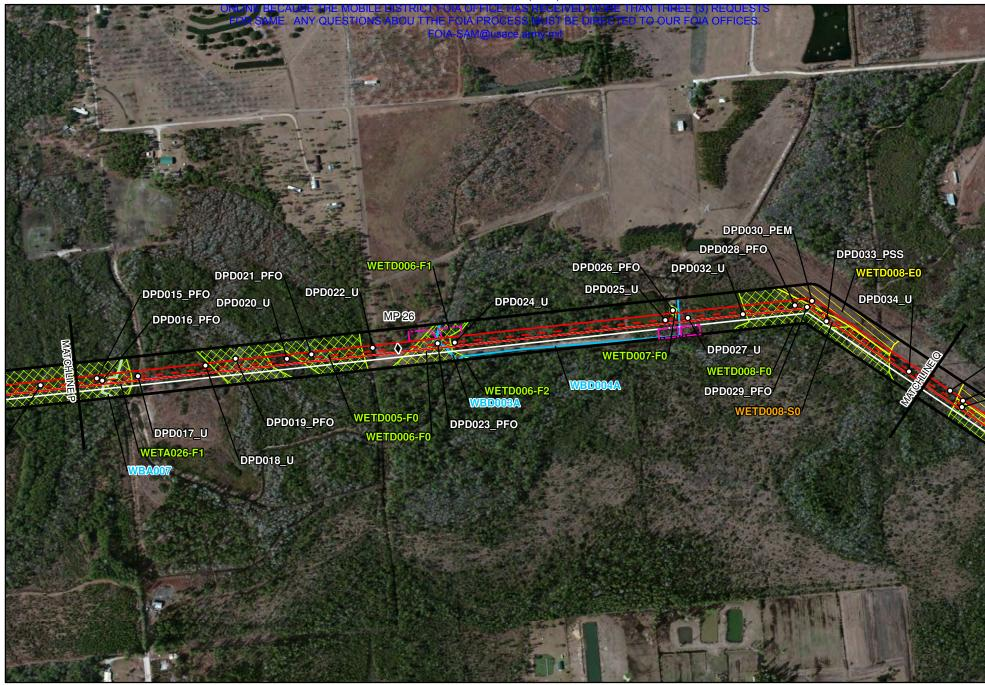
















Background: Bing Maps Hybrid (2012)
Mapper: JR
Approved By: Preliminary Draft
SWCA Project No: 22932
Date Produced: 8/20/2012
Revision Date:
0 500 Feet
Coordinate System: NAD 1983 UTM Zone 16N
Units Foot US







COMMENT:
USACE MOBILE DISTRICT

Background: Bing Maps Hybrid (2012)
Mapper: JR
Approved By: Prelliminary District
SWCA Project No: 2993:
Date Produced: 80/202012
Revision Date:

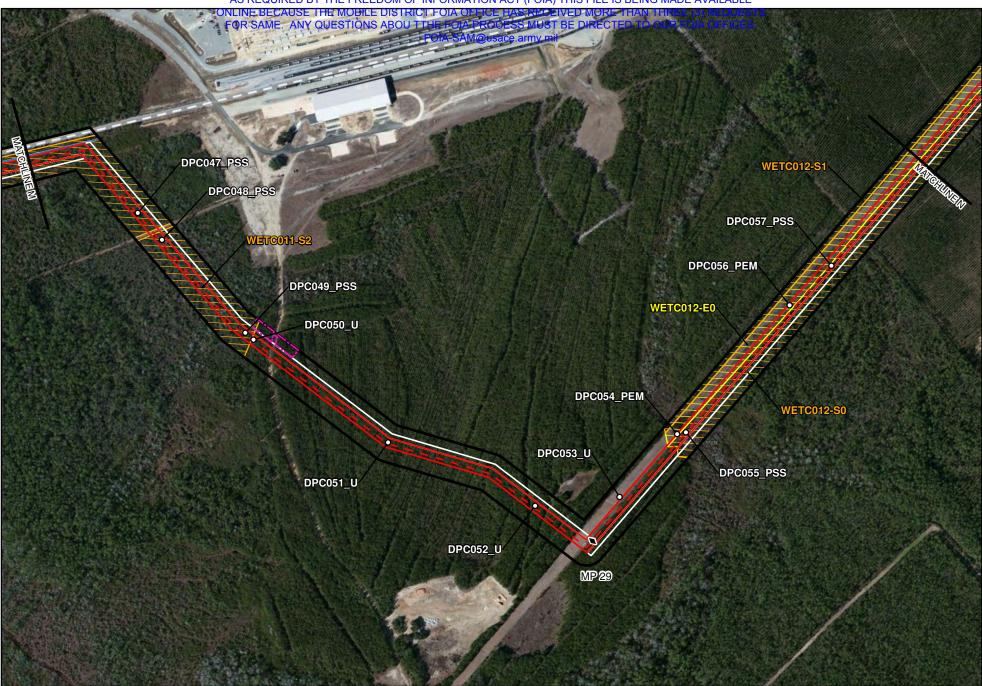
0 250 500 Feet
Coordinate System: NAO 1883 UTM Zone 18N



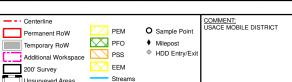




Background: Bing Maps Hybrid (2012)
Mapper: JR
Approved By: Preliminary Draft
SWCA Project No: 22932
Date Produced: 820/2012
Revision Date:
0 500 Feet
Coordinate System: NAD 1983 UTM Zere 16N
Unit: Foot US







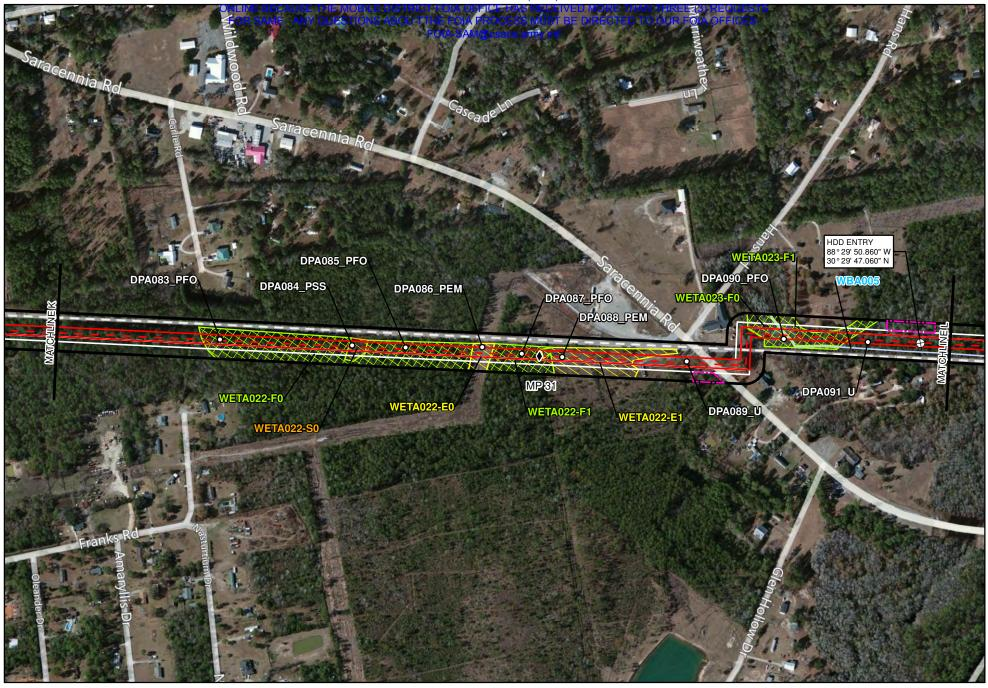




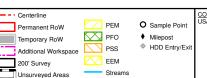












COMMENT:
USACE MOBILE DISTRICT

Background: Bing Maps Hybrid (2012)
Mapper: JR
Approved By: Prelliminary District
SWCA Project No: 2993:
Date Produced: 820/2012
Revision Date:

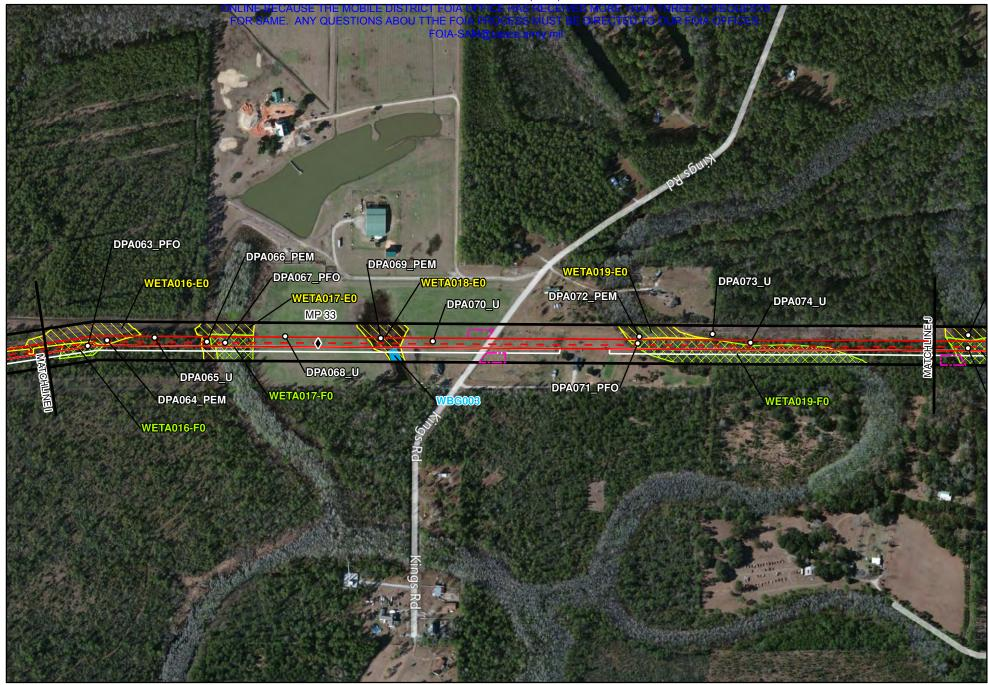
0 250 Feet

Coordinate System: NACI 1983 UTM Zone 16N





Background: Bing Maps Hybrid (2012)
Mapper: JR
Approved By: Preliminary Draft
SWCA Project No: 22992
Date Produced: 8/20/2012
Revision Date:
0 250 500 Feet
Coordinate System: NAD 1983 UTM Zone 16N
Units: Feet US







Background: Bing Maps Hybrid (2012)
Mapper: JR
Approved By: Preliminary Draft
SWCA Project No: 22932
Date Produced: 8/20/2012
Revision Date:
0 250 500 Feet
Coordnate System: NAO 1983 UTM Zone 16N
Unit: Foot US

